

Board of Adjustment Staff Report

Meeting Date: November 4, 2021

Agenda Item: 8B

SPECIAL USE PERMIT CASE NUMBER: WSUP21-0026 (Sparks Mustang)

BRIEF SUMMARY OF REQUEST: A s

A special use permit for major grading for a warehousing and distribution facility

STAFF PLANNER:

Planner's Name: Katy Stark Phone Number: 775.328.3618 E-mail: <u>krstark@washoecounty.gov</u>

> Subject Property

CASE DESCRIPTION

For hearing, discussion and possible action to approve a special use permit for major grading and to vary grading standards to permit 2:1 graded slopes and allow finished grading to vary from the natural slope by more than 10 feet, and to vary landscaping standards to reduce exterior landscaping requirements. The requested grading would include 31.01 acres of land disturbance, approximately 450,000 cy of cut, and 103,000 cy of fill.

Applicant:	Industrial Realty Group	
Property Owner:	Sparks Mustang, LLC	
Location:	North of Interstate 80,	
	along the frontage road	
	at Exit 23 in Mustang	A
APN:	084-060-32 and 084-	
Dama d Cina au	090-04, 05, 12, 13 & 16	
Parcel Sizes:	17.66 acres and 18.6	0
	acres	Mi
Master Plan:	Industrial (I)	
Regulatory Zone:	Industrial (I)	
Area Plan:	Truckee Canyon	
Development Code:	Authorized in Article	
	438, Grading; and	
	Article 810, Special Use	
	Permits	
Commission District:	4 – Commissioner	
	Hartung	
	5	

Uicinity Map

STAFF RECOMMENDATION

APPROVE

PARTIAL APPROVAL WITH CONDITIONS

DENY

POSSIBLE MOTION

I move that, after giving reasoned consideration to the information contained in the staff report and information received during the public hearing, the Washoe County Board of Adjustment partially approve Special Use Permit Case Number WSUP21-0026 for Industrial Realty Group, with the conditions included as Exhibit A to this matter. This partial approval includes varying grading standards to permit 2:1 graded slopes on the portion of the site surrounding the warehouse but requiring 3:1 slopes surrounding the storage yard, varying grading standards to allow finished grading to vary from the natural slope by more than 10 feet, but not allowing the variance of landscaping standards to reduce exterior landscaping requirements. Standard landscaping code must be met. All five findings can be met in accordance with Washoe County Code Section 110.810.30.

(Motion with Findings on Page 12)

Staff Report Contents

Special Use Permit	
Site Plan	
Project Evaluation	5
Truckee Canyon Area Plan Evaluation	10
Reviewing Agencies	10
Recommendation	11
Motion	12
Appeal Process	12
Exhibits Contents	
Conditions of Approval	Exhibit A
Agency Comments	Exhibit B
Public Notice	Exhibit C
Project Application	Exhibit D

The technical reports submitted with the project application are extensive. To review the complete project application with technical reports on-line click <u>here</u> or contact Planning at <u>Planning@washoecounty.gov</u> to have a copy sent by email.

Special Use Permit

The purpose of a special use permit is to allow a method of review to identify any potential harmful impacts on adjacent properties or surrounding areas for uses that may be appropriate within a regulatory zone; and to provide for a procedure whereby such uses might be permitted by further restricting or conditioning them so as to mitigate or eliminate possible adverse impacts. If the Board of Adjustment grants an approval of the special use permit, that approval is subject to conditions of approval. Conditions of approval are requirements that need to be completed during different stages of the proposed project. Those stages are typically:

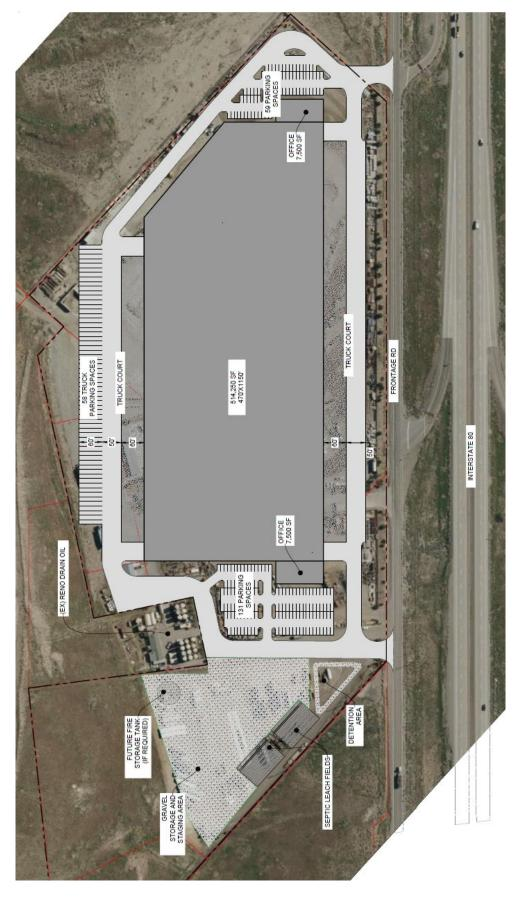
- Prior to permit issuance (i.e. a grading permit, a building permit, etc.)
- Prior to obtaining a final inspection and/or a certificate of occupancy on a structure
- Prior to the issuance of a business license or other permits/licenses
- Some conditions of approval are referred to as "operational conditions." These conditions must be continually complied with for the life of the business or project.

The conditions of approval for Special Use Permit Case Number WSUP21-0026 are attached to this staff report and will be included with the action order, if approved.

The subject property is designated as Industrial (I). The proposed use of a warehousing and distribution facility, which is classified a Wholesaling, Storage and Distribution, Light, is allowed by right in the Industrial regulatory zone per WCC 110.302.05.4; a special use permit is not required. The proposed grading is allowed with a special use permit (SUP) per WCC 110.438.35. Therefore, the applicant is seeking approval of this SUP for major grading from the Board of Adjustment.

Additionally, Article 810, Special Use Permits, allows the Board of Adjustment to vary development code standards in conjunction with the approval process per WCC 110.810.20(e). The Board of Adjustment will be ruling on the requests to vary standards below:

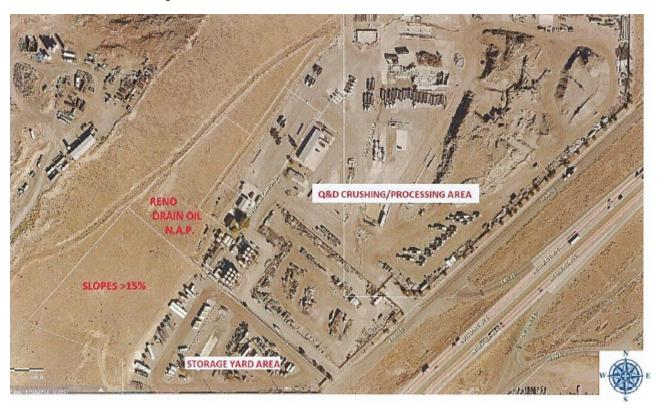
Variance(s) Requested Eliminate northern and eastern perimeter landscaping	Relevant Code110.412.45(b)–IndustrialandAgriculturalUseTypes,RequiredYardsAdjoiningStreets	Supported by Staff No
Allow 2:1 graded slopes on northern project boundary	110.438.45(a) – Grading of Slopes	Yes, but require 3:1 slopes surrounding the storage yard
Vary natural grade by more than 10 percent	110.438.45(c) – Grading of Slopes	Yes



<u>Site Plan</u>

Project Evaluation

The applicant is requesting a special use permit for major grading to construct a 529,250± square foot warehousing and distribution facility. The project site consists of 36.26± acres located on the north side of Interstate 80 in Mustang. The project site is currently developed as an industrial materials processing plant operated by Q&D Construction. The current operations include the crushing and processing of construction debris such as concrete and asphalt for future use in other construction applications. Storage of heavy equipment, pre-cast operations, and various industrial support services are also conducted on the site. In order to construct the new warehouse, the existing Q&D operations will vacate the site, including the removal of site debris and existing dilapidated buildings. According to the applicant, these previous operations have already disturbed all developable portions of the property (approximately 85% of the total site area). The aerial view below shows the existing site disturbance.



The applicant is requesting a special use permit to allow for major grading in order to establish a new 529,250± square foot warehousing and distribution facility. This warehousing use is classified as "Wholesaling, Storage and Distribution, Light" and is allowed in the Industrial regulatory zone by right, per WCC 110.302.05.4. As such, a special use permit is not required in order for the warehousing and distribution facility to be built. A portion of the project site shows a "gravel storage and staging area". According to the applicant, this area will have a gravel road/base and may include staging or storage of trucks and/or equipment. The "Storage of Operable Vehicles" use type is allowed by right in the Industrial regulatory Zone.

The applicant is also requesting a special use permit to allow for major grading on the project site. The grading for the proposed project exceeds major grading thresholds per WCC 110.438.35(a) on slopes 15% or less, and a special use permit is required for the grading component of the project. These are the grading thresholds from WCC 110.438.35(a) that are pertinent to the special use permit request:

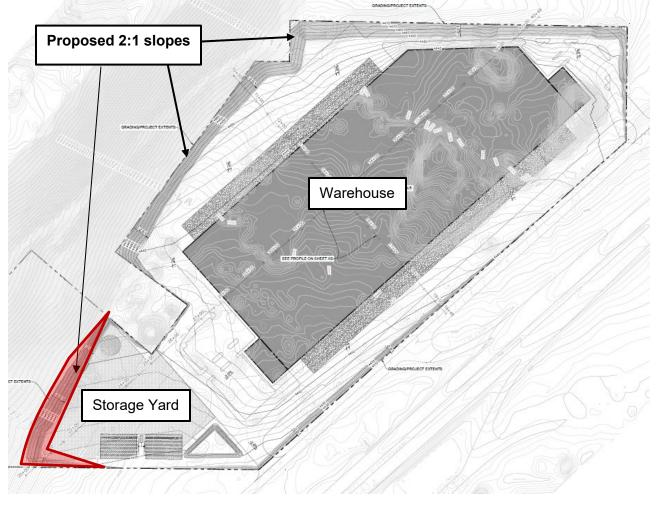
- 1) Grading on slopes of less than (flatter than) fifteen (15) percent:
 - i. Area:
 - C. Grading of an area of more than four (4) acres on a parcel of any size;

- ii. Volume:
 - A. Excavation of five thousand (5,000) cubic yards or more whether the material is intended to be permanently located on the project site or temporarily stored on a site for relocation to another, final site,

The applicant is proposing to grade 31.01± acres with the project, which constitutes an area of more than four acres and triggers the major grading threshold. Additionally, grading for the project will include approximately 450,000 cubic yards of cut and 103,000 cubic yards of fill. This volume of cut and fill exceeds the 5,000 cubic yard trigger for major grading. The applicant has indicated that the entirety of the site is already heavily disturbed, and the requested grading would act as a recontouring of the existing areas of disturbance. Additionally, the applicant has indicated that the excess 347,000 cubic yards of cut is material that is compacted fill and recycling material that is currently being processed by Q&D Construction at the existing onsite facility and is not needed for the warehousing use. Q&D has been processing this material in conjunction with active projects and the material is slated to be exported from the site regardless of this proposed warehousing project. By removing this excess material, Q&D is essentially returning the site back to its "natural" grade. Washoe County Engineering has provided conditions for the grading plan, which are included in Exhibit A of this staff report.

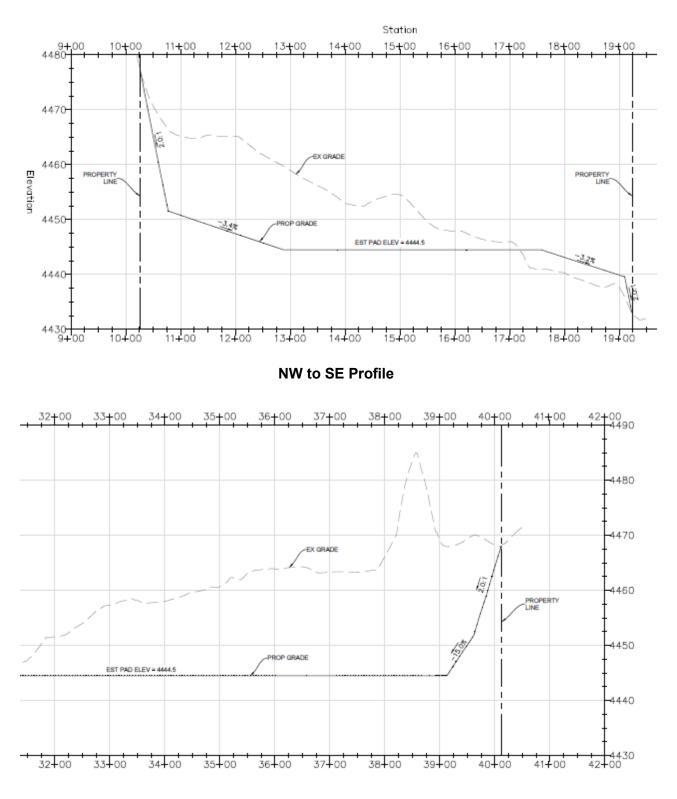
As part of this special use permit, the applicant is asking to allow 2:1 slopes along the northern project boundary. The applicant has stated that 3:1 slopes would extend significantly further to the north and would result in visual impacts, while 2:1 slopes will be fully screened by the warehouse. WCC Section 110.438.45(a) requires that grading not result in slopes in excess of, or steeper than, three horizontal to one vertical (3:1) except in several situations listed in this section of code. One of those exceptions is cut slopes proposed to be located behind civic, commercial and industrial buildings, when the cut slope is shorter than and substantially screened by the proposed building. Such slopes are subject to approval of a Director's Modification of Standards by the Director of Community Development. However, WCC Section 110.810.20(e) also allows the Board of Adjustment to vary standards of the Development Code as part of the approval of a special use permit application.

The proposed 2:1 slopes are shown in dark gray in the image below. Staff has highlighted the southernmost proposed 2:1 slopes in red. The majority of these requested 2:1 slopes are located behind the proposed warehouse and will be substantially screened by the warehouse. The applicant also intends to use the spaces behind and on either side of the future warehouse for parking and traffic flow, which would be aided by the additional space provided by 2:1 slopes. Staff recommends approving the requested 2:1 slopes surrounding the warehouse (gray in the image below). Staff does not recommend approval of the 2:1 slopes surrounding the storage yard (highlighted in red) shown in the southernmost portion of the site, as these slopes will not be blocked by the warehouse. Staff recommends the required 3:1 slopes in the location highlighted in red.



The applicant has stated that native revegetation will be used to stabilize the proposed 2:1 slopes. The applicant has also stated that the native seed mix will be approved by the Washoe-Storey Conservation District (WSCD). Washoe County Parks and Open Space (Parks) staff expressed that it is much more difficult to revegetate 2:1 slopes than it is to revegetate 3:1 slopes, and temporary irrigation will likely be required. The applicant stated in the application that temporary irrigation will be provided, if necessary, at revegetation locations. Staff has provided a condition requiring temporary irrigation in the Conditions of Approval (Exhibit A). Parks, WSCD, and Engineering provided conditions of approval related to revegetation of the cut slopes; these conditions are included in Exhibit A.

The applicant is also requesting to vary the natural slope by more than ten (10) feet in elevation. While this request was not initially included in the application materials, the grading plan submitted with the application does show multiple locations where the proposed grade would be more than ten feet lower than the existing elevation. Several examples are shown in the images below.



SW to NE Profile

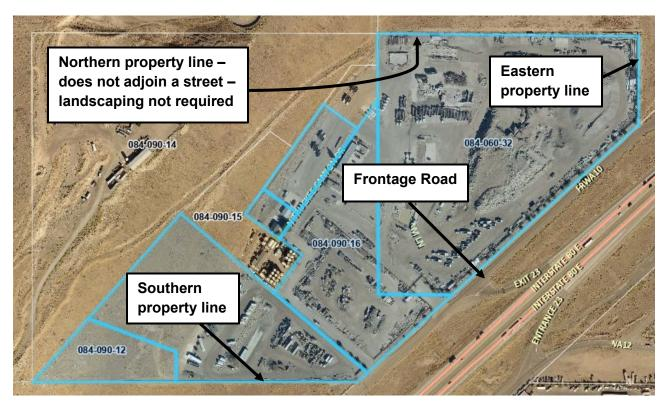
The applicant submitted a written request after the original application submittal asking to vary WCC Section 110.438.45(c). The applicant stated that grading, as proposed, will result in significantly less disturbance than what would result if the provisions of the code were enforced and will provide for a more natural finished appearance. WCC Section 110.438.45(c) requires that finished grading shall not vary from the natural slope by more than ten (10) feet in elevation. Exposed finish grade slopes greater than ten (10) feet in height may be allowed upon the approval of a director's modification of standards by the Director of Community Development upon recommendation by the County

Engineer. However, WCC Section 110.810.20(e) also allows the Board of Adjustment to vary standards of the Development Code as part of the approval of a special use permit application. Per WCC Section 110.438.45(c), approval of this modification of standards requires a determination that:

- (i) The proposed cut and/or fill slopes include stepped-back structural containment (retaining walls) that form terraces, and;
- (ii) The proposed terraces include landscaping, are a minimum of six (6) feet in width and have a slope flatter than three horizontal to one vertical (3:1).
- (iii) Retaining walls used to create terraces are limited to a maximum vertical height of ten (10) feet, when located outside any required yard setback.
- (iv) Terrace widths shall be at least sixty (60) percent of the height of the higher of the two (2) adjacent retaining walls.
- (v) Bench widths shall be at least four (4) feet.

Staff recommends approval of the applicant's request to allow finished grading that varies from the natural slope by more than ten (10) feet in elevation, provided that the above listed requirements (i though v) are met. These requirements have been included with the Conditions of Approval in Exhibit A.

The applicant's final request to modify standards is a request to eliminate northern and eastern perimeter landscaping. WCC Section 110.412.45(b), Industrial and Agricultural Use Types, Required Yards Adjoining Streets, states that all required yards which adjoin a street shall be landscaped and shall include at least one (1) tree for every fifty (50) linear feet, or fraction thereof. The northern perimeter of this property does not adjoin a street and does not require landscaping. Staff does not support the applicant's request to vary the landscaping requirements but rather recommends that the applicant meet full landscaping requirements, per code, and include at least one (1) tree for every fifty (50) linear feet for the property line running along the frontage road, the property line on the east which adjoins the frontage road, and the property line on the south which also adjoins the frontage road. An image of said property lines is provided below.



The applicant has indicated that mature trees already exist along the frontage road, and their intention is to include additional shrubs to ensure full compliance with Washoe County standards.

Truckee Canyon Area Plan Evaluation

The subject parcel is located within the Truckee Canyon Area Plan. The following is/are the pertinent policy(ies) from the Area Plan:

Relevant Area Plan Policies Reviewed

Policy	Brief Policy Description	Complies	Condition of Approval
TC 1.1	Ensure that the scenic views of the Truckee Canyon planning area remain unobstructed.	Yes	The scenic views will not be altered from their current status, as the site is already disturbed.
TC 1.3	Proposed developments shall be reviewed to ensure the view from Interstate 80 is preserved. Height limitations and setbacks will help preserve the visually predominant ridges and escarpments.	Yes	Height limitations and setbacks will be required to conform to WCC when a building permit is submitted for the warehouse. Landscaping along all yards adjoining a street will preserve views from Interstate 80.
TC 3.2	Development of such resources shall not be detrimental to surrounding properties, land uses and the environment in general.	Yes	Development of the site is compatible with surrounding properties and land uses.

Reviewing Agencies

The following agencies/individuals received a copy of the project application for review and evaluation.

Agency	Sent to Review	Responded	Provided Conditions	Contact
Nevada Dept of Env Protection	\boxtimes			
Nevada Dept of Transportation	\boxtimes	\boxtimes	\boxtimes	Alex Wolfson / <u>AWolfson@dot.nv.gov</u>
Nevada Div. of Wildlife	\boxtimes			
Washoe County Building & Safety	\boxtimes	\boxtimes		Dan Holly / <u>dholly@washoecounty.gov</u>
Washoe County Parks & Open Spaces				Sophia Kirschenman / skirschenman@washoecounty.g ov
Washoe County Water Rights	\boxtimes	\boxtimes		Vahid Behmaram / vbehmaram@washoecounty.gov
Washoe County Engineering				Robert Wimer, P.E., & Mitch Fink / <u>rwimer@washoecounty.gov</u> & <u>mfink@washoecounty.gov</u>
Washoe County Sherriff	\boxtimes			
WCHD – Air Quality	\boxtimes	\boxtimes	\boxtimes	Genine Rosa / grosa@washoecounty.gov
WCHD – Environment Health	\boxtimes	\boxtimes	\boxtimes	David Kelly / DAKelly@washoecounty.gov
Truckee Meadows Fire Protection District	\boxtimes	\boxtimes	\boxtimes	Brittany Lemon / blemon@tmfpd.us
RTC Washoe	\boxtimes			

Washoe-Storey Conservation	\boxtimes	\boxtimes	\boxtimes	Jim Shaffer & Bret Tyler /
District				shafferjam51@gmail.com &
				brettyler2@gmail.com

All conditions required by the contacted agencies can be found in Exhibit A, Conditions of Approval.

Staff Comment on Required Findings

WCC Section 110.810.30, Article 810, *Special Use Permits*, requires that all of the following findings be made to the satisfaction of the Washoe County Board of Adjustment before granting approval of the request. Staff has completed an analysis of the special use permit application and has determined that the proposal is in compliance with the required findings as follows.

1. <u>Consistency.</u> That the proposed use is consistent with the action programs, policies, standards and maps of the Master Plan and the Truckee Canyon Area Plan.

<u>Staff Comment:</u> Staff has reviewed the Master Plan and the Truckee Canyon Area Plan, and the project is consistent with these plans.

2. <u>Improvements.</u> That adequate utilities, roadway improvements, sanitation, water supply, drainage, and other necessary facilities have been provided, the proposed improvements are properly related to existing and proposed roadways, and an adequate public facilities determination has been made in accordance with Division Seven.

<u>Staff Comment:</u> The grading will allow for the establishment of a warehousing and distribution facility, as well as the cleanup of debris currently on the site. Appropriate roadways and access to those roadways already exists. Stormwater detention will be provided at the southwest corner of the site, ensuring that flows off the property are equal to or less than those in the pre-development condition.

3. <u>Site Suitability.</u> That the site is physically suitable for a warehousing and distribution facility and for the intensity of such a development.

<u>Staff Comment:</u> The site is located in the Industrial regulatory zone, which is designated as an appropriate location for warehouses. Surrounding properties are being used for warehousing and industrial uses. There are no abutting residential uses. All developable portions of the property are already disturbed and in use for the processing of construction debris, the storage of heavy equipment, pre-cast operations, and various industrial support services. The establishment of a warehouse will result in improvements to the property.

4. <u>Issuance Not Detrimental.</u> That issuance of the permit will not be significantly detrimental to the public health, safety or welfare; injurious to the property or improvements of adjacent properties; or detrimental to the character of the surrounding area.

<u>Staff Comment</u>: All developable portions of the property are currently disturbed and in use. The proposed project will result in the removal of site debris and dilapidated buildings, and improvements will be made to the property, including paving, landscaping, and the installation of the warehouse building. There are no abutting residential properties to be disturbed by the construction process.

5. <u>Effect on a Military Installation</u>. Issuance of the permit will not have a detrimental effect on the location, purpose or mission of the military installation.

<u>Staff Comment:</u> There is no military installation within the area of required notice for this special use permit; therefore, the project will have no effect on a military installation.

Recommendation

After a thorough analysis and review, Special Use Permit Case Number WSUP21-0026 is being recommended for partial approval with conditions. Staff offers the following motion for the Board's consideration.

<u>Motion</u>

I move that, after giving reasoned consideration to the information contained in the staff report and information received during the public hearing, the Washoe County Board of Adjustment partially approve Special Use Permit Case Number WSUP21-0026 for Industrial Realty Group, with the conditions included as Exhibit A to this matter. This partial approval includes varying grading standards to permit 2:1 graded slopes on the portion of the site surrounding the warehouse but requiring 3:1 slopes surrounding the storage yard, varying grading standards to allow finished grading to vary from the natural slope by more than 10 feet, but not allowing the variance of landscaping standards to reduce exterior landscaping requirements. Standard landscaping code must be met. All five findings can be met in accordance with Washoe County Code Section 110.810.30:

- 1. <u>Consistency.</u> That the proposed use is consistent with the action programs, policies, standards and maps of the Master Plan and the Truckee Canyon Area Plan;
- 2. <u>Improvements.</u> That adequate utilities, roadway improvements, sanitation, water supply, drainage, and other necessary facilities have been provided, the proposed improvements are properly related to existing and proposed roadways, and an adequate public facilities determination has been made in accordance with Division Seven;
- 3. <u>Site Suitability.</u> That the site is physically suitable for a warehousing and distribution facility and for the intensity of such a development;
- 4. <u>Issuance Not Detrimental.</u> That issuance of the permit will not be significantly detrimental to the public health, safety or welfare; injurious to the property or improvements of adjacent properties; or detrimental to the character of the surrounding area;
- 5. <u>Effect on a Military Installation</u>. Issuance of the permit will not have a detrimental effect on the location, purpose or mission of the military installation.

Appeal Process

Board of Adjustment action will be effective 10 calendar days after the written decision is filed with the Secretary to the Board of Adjustment and mailed to the applicant, unless the action is appealed to the Washoe County Board of County Commissioners, in which case the outcome of the appeal shall be determined by the Washoe County Board of County Commissioners. Any appeal must be filed in writing with the Planning and Building Division within 10 calendar days from the date the written decision is filed with the Secretary to the Board of Adjustment and mailed to the applicant.

Applicant:	Industrial Realty Group Attn: Rex Massey 11111 Santa Monica Blvd. Los Angeles, CA 90025
Email:	rmassey@irgra.com
Owner:	Sparks Mustang, LLC Attn: Justin Lichter 11111 Santa Monica Blvd.
Email:	Los Angeles, CA 90025 jlichter@industrialrealtygroup.com

Consultant:	Christy Corporation, LTD
	Attn: Mike Railey
	1000 Kiley Pkwy.
	Sparks, NV 89436
Email:	mike@christynv.com



Conditions of Approval

Special Use Permit Case Number WSUP21-0026

The project approved under Special Use Permit Case Number WSUP21-0026 shall be carried out in accordance with the conditions of approval granted by the Board of Adjustment on November 4, 2021. Conditions of approval are requirements placed on a permit or development by each reviewing agency. These conditions of approval may require submittal of documents, applications, fees, inspections, amendments to plans, and more. These conditions do not relieve the applicant of the obligation to obtain any other approvals and licenses from relevant authorities required under any other act.

<u>Unless otherwise specified</u>, all conditions related to the approval of this special use permit shall be met or financial assurance must be provided to satisfy the conditions of approval prior to issuance of a grading or building permit. The agency responsible for determining compliance with a specific condition shall determine whether the condition must be fully completed or whether the applicant shall be offered the option of providing financial assurance. All agreements, easements, or other documentation required by these conditions shall have a copy filed with the County Engineer and the Planning and Building Division.

Compliance with the conditions of approval related to this special use permit is the responsibility of the applicant, his/her successor in interest, and all owners, assignees, and occupants of the property and their successors in interest. Failure to comply with any of the conditions imposed in the approval of the special use permit may result in the institution of revocation procedures.

Washoe County reserves the right to review and revise the conditions of approval related to this Special Use Permit should it be determined that a subsequent license or permit issued by Washoe County violates the intent of this approval.

For the purpose of conditions imposed by Washoe County, "may" is permissive and "shall" or "must" is mandatory.

Conditions of approval are usually complied with at different stages of the proposed project. Those stages are typically:

- Prior to permit issuance (i.e., grading permits, building permits, etc.).
- Prior to obtaining a final inspection and/or a certificate of occupancy.
- Prior to the issuance of a business license or other permits/licenses.
- Some " conditions of approval" are referred to as "operational conditions." These conditions must be continually complied with for the life of the project or business.

The Washoe County Commission oversees many of the reviewing agencies/departments with the exception of the following agencies.

• The DISTRICT BOARD OF HEALTH, through the Washoe County Health District, has jurisdiction over all public health matters in the Health District. Any conditions set by the Health District must be appealed to the District Board of Health. FOLLOWING ARE CONDITIONS OF APPROVAL REQUIRED BY THE REVIEWING AGENCIES. EACH CONDITION MUST BE MET TO THE SATISFACTION OF THE ISSUING AGENCY.

Washoe County Planning and Building Division

1. The following conditions are requirements of Planning and Building, which shall be responsible for determining compliance with these conditions.

Contact Name – Katy Stark, 775.328.3618, <u>krstark@washoecounty.gov</u>

- a. The applicant shall attach a copy of the action order approving this project to all permits and applications (including building permits) applied for as part of this special use permit.
- b. The applicant shall demonstrate substantial conformance to the plans approved as part of this special use permit. The Planning and Building Division shall determine compliance with this condition.
- c. The applicant shall submit construction plans, with all information necessary for comprehensive review by Washoe County, and initial building permits shall be issued within two years from the date of approval by Washoe County. The applicant shall complete construction within the time specified by the building permits. Compliance with this condition shall be determined by the Planning and Building Division.
- d. A note shall be placed on all construction drawings and grading plans stating:

NOTE

Should any cairn or grave of a Native American be discovered during site development, work shall temporarily be halted at the specific site and the Sheriff's Office as well as the State Historic Preservation Office of the Department of Conservation and Natural Resources shall be immediately notified per NRS 383.170.

- e. The business license will be obtained to for the new use.
- f. The following **Operational Conditions** shall be required for the life of the business:
 - i. Failure to comply with any of the conditions of approval shall render this approval out of conformance and subject to revocation.
 - ii. The applicant and any successors shall direct any potential purchaser/operator of the site and/or the administrative permit to meet with Planning and Building to review conditions of approval prior to the final sale of the site and/or the administrative permit. Any subsequent purchaser/operator of the site and/or the administrative permit shall notify Planning and Building of the name, address, telephone number, and contact person of the new purchaser/operator within 30 days of the final sale.
- g. Temporary irrigation shall be required on all revegetated 2:1 slopes in order to meet the requirements for revegetation under WCC 110.412.67.
- h. Finish grading may vary from the natural slope by more than ten (10) feet in elevation on this project provided that these areas abide by the following mitigating standards:
- i. The proposed cut and/or fill slopes include stepped-back structural containment (retaining walls or stabilized slopes) that form terraces, and;

- j. The proposed terraces include landscaping, are a minimum of six (6) feet in width and have a slope flatter than three horizontal to one vertical (3:1).
- k. Retaining walls or stabilized slopes used to create terraces are limited to a maximum vertical height of ten (10) feet, when located outside any required yard setback.
- I. Terrace widths shall be at least sixty (60) percent of the height of the higher of the two (2) adjacent retaining walls.
- m. Bench widths shall be at least four (4) feet.

Washoe County Engineering and Capital Projects

2. The following conditions are requirements of the Engineering Division, which shall be responsible for determining compliance with these conditions.

GENERAL CONDITIONS

Contact Name - Robert Wimer, P.E., 775.328.2059, rwimer@washoecounty.gov

- a. A complete set of construction improvement drawings, including an on-site grading plan, shall be submitted when applying for a building/grading permit. Grading shall comply with best management practices (BMP's) and shall include detailed plans for grading, site drainage, erosion control (including BMP locations and installation details), slope stabilization, and mosquito abatement. Placement or removal of any excavated materials shall be indicated on the grading plan. Silts shall be controlled on-site and not allowed onto adjacent property.
- b. For construction areas larger than 1 acre, the developer shall obtain from the Nevada Division of Environmental Protection a Stormwater Discharge Permit or Waiver for construction and submit a copy to the Engineering Division prior to issuance of a grading permit.
- c. The developer shall complete and submit the Construction Permit Submittal Checklist and pay the Construction Stormwater Inspection Fee prior to obtaining a grading permit. The County Engineer shall determine compliance with this condition.
- d. Applicant shall indicate on the plans where exported materials will be taken and a grading permit shall be obtained for the import site.
- e. Exported materials shall not be sold without the proper business license.
- f. A grading bond of \$2,000/acre of disturbed area shall be provided to the Engineering Division prior to any grading.
- g. Cross-sections indicating cuts and fills shall be submitted when applying for a grading permit. Estimated total volumes shall be indicated.
- h. All disturbed areas left undeveloped for more than 30 days shall be treated with a dust palliative. Disturbed areas left undeveloped for more than 45 days shall be revegetated. Methods and seed mix must be approved by the County Engineer with technical assistance from the Washoe-Storey Conservation District. The applicant shall submit a revegetation plan to the Washoe-Storey Conservation District for review.

DRAINAGE (COUNTY CODE 110.416, 110.420, and 110.421)

Contact Name – Robert Wimer, P.E., 775.328.2059, rwimer@washoecounty.gov

i. A detailed hydrology/hydraulic report prepared by a registered engineer shall be submitted to the Engineering Division for review and approval. The report shall include the locations, points of entry and discharge, flow rates and flood limits of all 5- and 100-

year storm flows impacting both the site and offsite areas and the methods for handling those flows. The report shall include all storm drain pipe and ditch sizing calculations and a discussion of and mitigation measures for any impacts on existing offsite drainage facilities and properties.

- j. Any increase in storm water runoff resulting from the development and based upon the 5-year storm shall be detained on site to the satisfaction of the County Engineer.
- k. Standard reinforced concrete headwalls or other approved alternatives shall be placed on the inlet and outlet of all drainage structures and rip rap shall be used to prevent erosion at the inlets and outlets of all pipe culverts to the satisfaction of the County Engineer.
- I. The developer shall provide pretreatment for petrochemicals and silt for all storm drainage from the site to the satisfaction of the County Engineer.
- m. The following note shall be added to the construction drawings; "All properties, regardless if they are located within or outside of a FEMA designated flood zone, may be subject to flooding. The property owner is required to maintain all drainage easements and natural drainages and not perform or allow unpermitted and unapproved modifications to the property that may have detrimental impacts to surrounding properties."

Truckee Meadows Fire Protection District

3. The following condition is a requirement of the Truckee Meadows Fire Protection District, which shall be responsible for determining compliance with this condition.

Contact Name – Brittany Lemon, 775.326.6079, <u>blemon@tmfpd.us</u>

a. This project shall meet and comply with all requirements of currently adopted TMFPD fire codes, ordinances, and standards at the time of construction to include infrastructure for fire apparatus access roads and water supply. <u>https://tmfpd.us/fire-code/</u>

Washoe County Health District, Air Quality Management Division

4. The following conditions are requirements of the Washoe County Health District, Air Quality Management Division, which shall be responsible for determining compliance with these conditions.

Contact Name – Genine Rosa, 775.784.7204, grosa@washoecounty.gov

- a. A Dust Control Permit will be required prior to breaking ground, failure to do so may result in enforcement action resulting in a Notice of Violation with associated fines. For Dust Control Permit questions call AQMD at 775-784-7200 or visit www.OurCleanAir.com.
- b. Acknowledgement of Asbestos Assessment and NESHAP notifications would be needed for any structures to be demoed.
- c. There is a Stationary Source permit for the existing Q&D facility, this would need to be modified if moving or closed.

Washoe County Health District, Environmental Health Services

5. The following conditions are requirements of the Washoe County Health District, Environmental Health Services, which shall be responsible for determining compliance with these conditions.

Contact Name – David Kelly, 775.328.2434, DAKelly@washoecounty.gov

- a. If the project does get approval to connect to the nearby Truckee Canyon public water system (TMWA owned), all existing domestic wells will be required to be abandoned. The abandonment requires a permit from EHS.
- b. If the project does not end up connecting to the public water system, the project will require permitting from Nevada Bureau of Safe Drinking Water as a public water system.
- c. The commercial septic system for the project will require permitting through Nevada Bureau of Water Pollution Control. Any existing septic tanks will be required to be properly abandoned. The abandonment(s) will require permitting through EHS.

Nevada Department of Transportation (NDOT)

6. The following conditions are requirements of Nevada Department of Transportation (NDOT), which shall be responsible for determining compliance with these conditions.

Contact Name – Alex Wolfson, PE, PTOE, 775.834.8365, AWolfson@dot.nv.gov

- a. The proposed project is directly adjacent and proposes access to the frontage road on the north side of I-80. This frontage road is an NDOT owned road that is officially designated as Washoe County Frontage Road 10 (FRWA10) and functionally classified as an urban frontage road.
- b. NDOT requires the use of legal, permitted accesses to the state highway system. An NDOT occupancy permit will be required for the proposed access and any other improvements proposed within the FRWA10 right of way.
- c. All work proposed within or adjacent to the FRWA10 right of way must comply with NDOT's Standard Plans, Access Management System and Standards, Terms and Conditions Relating to Right-of-Way Occupancy Permits, and Drainage Manual current version at the time of application. Please contact the NDOT District II Permits Office at (775) 834-8330 for information about obtaining NDOT occupancy permits.
- d. The State defers to municipal government for land use development decisions. Public involvement for community development related improvements within or adjacent to NDOT right of way should be considered during the municipal land use development process. Significant improvements proposed within NDOT right of way may require additional public involvement. It is the responsibility of the applicant to perform such additional public involvement.
- e. This letter does not provide for approval or disapproval of any improvements proposed by the project. NDOT review during the occupancy permit process may result in modification to the proposed improvements or denial.

Washoe County Parks Program

7. The following conditions are requirements of the Washoe County Parks Program, which shall be responsible for determining compliance with these conditions.

Contact Name – Sophia Kirschenman, 775.328.3623, skirschenman@washoecounty.gov

- a. All imported fill materials are required to be "certified weed free" in order to prevent the spread of noxious weeds in Washoe County.
- b. Prior to the issuance of building or grading permits, the applicant shall submit a revegetation plan, prepared by a biologist or other qualified professional, to the Parks Program for review and approval. At a minimum, the plan will include: identification of the area of impact, to include the 2:1 or 3:1 slopes; a selection of native/perennial

adapted plants or seed mixes; irrigation provisions, as necessary; revegetation success criteria; and appropriate monitoring provisions.

Washoe-Storey Conservation District

8. The following conditions are requirements of Washoe-Storey Conservation District, which shall be responsible for determining compliance with these conditions.

Contact Names – Jim Shaffer and Bret Tyler, <u>shafferjam51@gmail.com</u> and <u>brettyler2@gmail.com</u>

a. A revegetation plan is required from a qualified professional. The revegetation plan shall include a seed mix based on the soil, contingency water plan, fertilizer plan, erosion control structures and a monitoring plan with updates provided to the Conservation District after the growing season (October 31) every year for a three-year period.

*** End of Conditions ***



STEVE SISOLAK Governor STATE OF NEVADA DEPARTMENT OF TRANSPORTATION 1263 S. Stewart Street Carson City, Nevada 89712

KRISTINA L. SWALLOW, P.E., Director

September 24, 2021

Washoe County Community Services Department Planning and Building Division 1001 East 9th Street Reno, NV 89512 Attention: Katy Stark, Planner

SENT VIA ELECTRONIC MAIL

RE: WSUP21-0026 Sparks Mustang

Dear Ms. Stark,

Nevada Department of Transportation (NDOT) District II staff has reviewed the following application and provided comments accordingly:

<u>Special Use Permit Case Number WSUP21-0026</u> - For hearing, discussion and possible action to approve a special use permit for major grading and to vary grading standards to permit 2:1 graded slope and to vary landscaping standards to reduce exterior landscaping requirements. The requested grading would include 31.01 acres of land disturbance, approximately 450,000 cy of cut, and 103,000 cy of fill.

NDOT comments:

- 1. The proposed project is directly adjacent and proposes access to the frontage road on the north side of I-80. This frontage road is an NDOT owned road that is officially designated as Washoe County Frontage Road 10 (FRWA10) and functionally classified as an urban frontage road.
- 2. NDOT requires the use of legal, permitted accesses to the state highway system. An NDOT occupancy permit will be required for the proposed access and any other improvements proposed within the FRWA10 right of way.
- All work proposed within or adjacent to the FRWA10 right of way must comply with NDOT's Standard Plans, Access Management System and Standards, Terms and Conditions Relating to Right-of-Way Occupancy Permits, and Drainage Manual current version at the time of application. Please contact the NDOT District II Permits Office at (775) 834-8330 for information about obtaining NDOT occupancy permits.
- 4. The State defers to municipal government for land use development decisions. Public involvement for community development related improvements within or adjacent to NDOT right of way should be considered during the municipal land use development process. Significant improvements proposed within NDOT right of way may require additional public involvement. It is the responsibility of the applicant to perform such

additional public involvement.

5. This letter does not provide for approval or disapproval of any improvements proposed by the project. NDOT review during the occupancy permit process may result in modification to the proposed improvements or denial.

Thank you for the opportunity to review this request. NDOT reserves the right to incorporate further changes as this project progresses. Should you have any questions, please contact me at (775) 834-8365.

Sincerely,

DocuSigned by: Alex Wolfson

Alex Wolfson, PE, PTOE Engineering Manager

Cc: Sondra Rosenberg – NDOT Assistant Director of Planning Mike Fuess – NDOT District Engineer Rod Schilling – NDOT Traffic Operations File

From:	Holly, Dan
То:	Stark, Katherine
Subject:	WSUP21-0026
Date:	Wednesday, September 15, 2021 7:08:24 AM
Attachments:	image001.png
	image002.png
	image003.png
	image004.png
	image005.png

Good Morning Katy: I have reviewed the above referenced application on behalf of Building and have no comments at this time. Thank You



Please tell us how we did by taking a quick <u>survey</u> Dan Holly Plans Examiner Supervisor, Planning and Building Division |Community Services Department <u>dholly@washoecounty.us</u> | Office: (775) 328-2027 1001 E. Ninth St., Bldg. A, Reno, NV 89512



WASHOE COUNTY COMMUNITY SERVICES DEPARTMENT

Regional Parks and Open Space

1001 EAST 9TH STREET RENO, NEVADA 89520-0027 PHONE (775) 328-3600 FAX (775) 328.3699

TO:	Katy Stark, Planner	WASHOE
FROM:	Sophia Kirschenman, Park Planner	COUNTY REGIONAL PARKS AND OPEN SPACE
DATE:	October 1, 2021	
SUBJECT:	Special Use Permit Case Number WSUP21-0026 (Sparks Mustang)	

I have reviewed WSUP21-0026 on behalf of the Washoe County Regional Parks and Open Space Program (Parks Program) and prepared the following comments:

If approved, this special use permit would allow for major grading to facilitate the redevelopment of an approximately 36-acre site located to the north of i-80 in the east Truckee Canyon near Lockwood. The site is bordered on two sides by public lands administered by the Bureau of Land Management. The applicant is also requesting to vary landscaping standards and grading standards, to allow for 2:1 slopes instead of the required 3:1 slopes. The application also states that the proposed 2:1 slopes would be stabilized with the use of native species revegetation. It is the position of the Parks Program that it is much more difficult to revegetate 2:1 slopes and this would likely require temporary irrigation. Given this information, the Parks Program offers the following conditions of approval:

- 1. All imported fill materials are required to be "certified weed free" in order to prevent the spread of noxious weeds in Washoe County.
- 2. Prior to the issuance of building or grading permits, the applicant shall submit a revegetation plan, prepared by a biologist or other qualified professional, to the Parks Program for review and approval. At a minimum, the plan will include: identification of the area of impact, to include the 2:1 or 3:1 slopes; a selection of native/perennial adapted plants or seed mixes; irrigation provisions, as necessary; revegetation success criteria; and appropriate monitoring provisions.





WWW.WASHOECOUNTY.US



WASHOE COUNTY COMMUNITY SERVICES

INTEGRITY COMMUNICATION SERVICE

P.O. Box 11130 Reno, Nevada 89520-0027 Phone: (775) 328-3600 Fax: (775) 328-3699

September 15, 2021

TO: Katy Stark, Planner, CSD, Planning & Development Division

FROM: Vahid Behmaram, Water Rights & Water Resources Consultant, CSD

SUBJECT: Special Use Permit Case Number WSUP21-0026 (Sparks Mustang)

Project description:

The applicant is proposing to approve a special use permit for major grading and to vary grading standards to permit 2:1 graded slopes and to vary landscaping standards to reduce exterior landscaping requirements. The requested grading would include 31.01 acres of land disturbance, approximately 450,000 cy of cut, and 103,000 cy of fill.

Location: North of Interstate 80, along the frontage road at Exit 23 in Mustang, Assessor's Parcel Numbers: 084-060-32 and 084-090-04, 05, 12, 13 and 16.

The Community Services Department (CSD) recommends approval of this project with the following Water Rights comments and/or conditions:

Comments:

None

Conditions:

There are no conditions of approval for this SUP.





WASHOE COUNTY COMMUNITY SERVICES DEPARTMENT Engineering and Capital Projects 1001 EAST 9TH STREET RENO, NEVADA 89512 PHONE (775) 328-3600 FAX (775) 328.3699

- Date: September 28, 2021
- To: Katy Stark, Planner
- From: Robert Wimer, P.E., Licensed Engineer
- Re: Special Use Permit for *Sparks Mustang WSUP21-0026* APN 084-060-32, 084-090-04, 084-090-05, 084-090-12, 084-090-13, 084-090-16

GENERAL PROJECT DISCUSSION

Washoe County Engineering staff has reviewed the above referenced application. The Special Use Permit is for the construction of an approximately 529,250 square foot warehousing and distribution facility and is located on approximately 36.26 acres at the north side of Interstate 80 in Mustang. The Engineering and Capital Projects Division recommends approval with the following comments and conditions of approval which supplement applicable County Code and are based upon our review of the site and the application prepared by Christy Corporation, Ltd. The County Engineer shall determine compliance with the following conditions of approval.

For questions related to sections below, please see the contact name provided.

GENERAL CONDITIONS

Contact Information: Robert Wimer, P.E. (775) 328-2059

- A complete set of construction improvement drawings, including an on-site grading plan, shall be submitted when applying for a building/grading permit. Grading shall comply with best management practices (BMP's) and shall include detailed plans for grading, site drainage, erosion control (including BMP locations and installation details), slope stabilization, and mosquito abatement. Placement or removal of any excavated materials shall be indicated on the grading plan. Silts shall be controlled on-site and not allowed onto adjacent property.
- 2. For construction areas larger than 1 acre, the developer shall obtain from the Nevada Division of Environmental Protection a Stormwater Discharge Permit or Waiver for construction and submit a copy to the Engineering Division prior to issuance of a grading permit.
- 3. The developer shall complete and submit the Construction Permit Submittal Checklist and pay the Construction Stormwater Inspection Fee prior to obtaining a grading permit. The County Engineer shall determine compliance with this condition.
- 4. Applicant shall indicate on the plans where exported materials will be taken and a grading permit shall be obtained for the import site.
- 5. Exported materials shall not be sold without the proper business license.





WWW.WASHOECOUNTY.US

QUALITY PUBLIC SERVICE

- 6. A grading bond of \$2,000/acre of disturbed area shall be provided to the Engineering Division prior to any grading.
- 7. Cross-sections indicating cuts and fills shall be submitted when applying for a grading permit. Estimated total volumes shall be indicated.
- 8. All disturbed areas left undeveloped for more than 30 days shall be treated with a dust palliative. Disturbed areas left undeveloped for more than 45 days shall be revegetated. Methods and seed mix must be approved by the County Engineer with technical assistance from the Washoe-Storey Conservation District. The applicant shall submit a revegetation plan to the Washoe-Storey Conservation District for review.

DRAINAGE (COUNTY CODE 110.416, 110.420, and 110.421)

Contact Information: Robert Wimer, P.E. (775) 328-2059

- 1. A detailed hydrology/hydraulic report prepared by a registered engineer shall be submitted to the Engineering Division for review and approval. The report shall include the locations, points of entry and discharge, flow rates and flood limits of all 5- and 100-year storm flows impacting both the site and offsite areas and the methods for handling those flows. The report shall include all storm drain pipe and ditch sizing calculations and a discussion of and mitigation measures for any impacts on existing offsite drainage facilities and properties.
- 2. Any increase in storm water runoff resulting from the development and based upon the 5-year storm shall be detained on site to the satisfaction of the County Engineer.
- 3. Standard reinforced concrete headwalls or other approved alternatives shall be placed on the inlet and outlet of all drainage structures and rip rap shall be used to prevent erosion at the inlets and outlets of all pipe culverts to the satisfaction of the County Engineer.
- 4. The developer shall provide pretreatment for petrochemicals and silt for all storm drainage from the site to the satisfaction of the County Engineer.
- 5. The following note shall be added to the construction drawings; "All properties, regardless if they are located within or outside of a FEMA designated flood zone, may be subject to flooding. The property owner is required to maintain all drainage easements and natural drainages and not perform or allow unpermitted and unapproved modifications to the property that may have detrimental impacts to surrounding properties."

TRAFFIC AND ROADWAY (COUNTY CODE 110.436)

Contact Information: Mitch Fink, (775) 328-2050

1. If the project will generate 80 or more weekday peak hour trips, provide A detailed traffic report prepared by a registered engineer addressing driveway locations and turning movements, delivery truck patterns and movements, and provide recommendations on

Subject:Sparks Mustang WSUP21-0026Date:September 28, 2021Page:3

acceleration/deceleration lanes, storage lanes, and access control to the satisfaction of NDOT and the County Engineer.

- 2. Driveway locations shall conform to the Washoe County Code Article 436 for commercial driveways.
- 3. An approved occupancy permit shall be obtained from the Nevada Department of Transportation (NDOT), for access to, from, or under roads and highways maintained by NDOT and a copy of said permit sent to the Engineering Division.

UTILITIES (County Code 422 & Sewer Ordinance)

Contact Information: Tim Simpson, P.E. (775) 954-4648

1. No Comments.

Special Use Permit Case Number WSUP21-0026 (Sparks Mustang)

Dust Control Permit will be required prior to breaking ground, failure to do so may result in enforcement action resulting in a Notice of Violation with associated fines. For Dust Control Permit questions call AQMD at 775-784-7200 or visit www.OurCleanAir.com.

Acknowledgement of Asbestos Assessment and NESHAP notifications would be needed for any structures to be demoed.

There is a Stationary Source permit for the existing Q&D facility, this would need to be modified if moving or closed.

P.S. – Please be sure to click the link below and sign up to receive air quality news, updates, public notices and more via e-mail.

Genine Rosa

Environmental Engineer II | Air Quality Management Division | Washoe County Health District grosa@washoecounty.gov | O: (775) 784-7204 | 1001 E. Ninth St., Bldg. B, Reno, NV 89512

*My schedule is 4 x 10's M-Th 7-5:30 off on Fridays.

www.OurCleanAir.com | Subscribe to get Air Quality Updates!



Please take our customer satisfaction survey by clicking here



September 23, 2021

Washoe County Community Services Planning and Development Division PO Box 11130 Reno, NV 89520-0027

RE: Sparks Mustang; 084-060-32 Special Use Permit; WSUP21-0026

Dear Washoe County Staff:

The following conditions are requirements of the Washoe County Health District, Environmental Health Division (EHS), which shall be responsible for determining compliance with these conditions.

- a) If the project does get approval to connect to the nearby Truckee Canyon public water system (TMWA owned), all existing domestic wells will be required to be abandoned. The abandonment requires a permit from EHS.
- b) If the project does not end up connecting to the public water system, the project will require permitting from Nevada Bureau of Safe Drinking Water as a public water system.
- c) The commercial septic system for the project will require permitting through Nevada Bureau of Water Pollution Control. Any existing septic tanks will be required to be properly abandoned. The abandonment(s) will require permitting through EHS.

If you have any questions or would like clarification regarding the foregoing, please contact David Kelly regarding all EHS comments.

Sincerely,

David Kelly EHS Supervisor Environmental Health Services Washoe County Health District



From:	Lemon, Brittany
То:	Stark, Katherine
Cc:	Way, Dale
Subject:	WSUP21-0026 (Sparks Mustang) Conditions of Approval
Date:	Monday, September 27, 2021 3:21:48 PM
Attachments:	image001.png

Hi Katy,

"This project shall meet and comply with all requirements of currently adopted TMFPD fire codes, ordinances, and standards at the time of construction to include infrastructure for fire apparatus access roads and water supply." https://tmfpd.us/fire-code/

Thank you!

Brittany Lemon Fire Captain - Fire Prevention | Truckee Meadows Fire & Rescue blemon@tmfpd.us | Office: 775.326.6079 | Cell: 775.379.0584 3663 Barron Way, Reno, NV 89511



"Committed to excellence, service, and the protection of life and property in our community"



Washoe-Storey Conservation District

Bret Tyler Chairmen Jim Shaffer Treasurer Cathy Canfield Storey app Jean Herman Washce app

1365 Corpotate Blvd. RenoNV 89502 775 857-8500 ext. 131 nevadaconservation.com

September 23, 2021

Washoe County Community Services Department

C/O Katy Stark, Planner

1001 E Ninth Street, Bldg. A

Reno, NV 89512

WSUP21-0026 Sparks Mustang

Dear Katy,

In reviewing the special use permit for major grading and permit 2:1 graded slope, the District has the following comments.

With the proposed detention basins, we recommend as a condition for approval to construct a low flow channel between the inlet to outlet pipe, lining the flow line with 4–6-inch rock. Additionally construct two feet by three feet deep by six feet long infiltration trench below the low flow channel to encourage ground water recharge and reduce water runoff. All ditches and swales have the flow line with 4–6-inch rock to reduce sediment runoff downstream.

The applicant states they will send the revegetation plan to the District in which we will require from a qualified professional that includes a seed mix based on the soil, contingency water plan, fertilizer plan, erosion control structures and a monitoring plan with updates provided to the Conservation District after the growing season (October 31) every year for a three-year period.

The District will require earth tone colors for the fencing such as brown, gray, or green colors and the exterior building finishes and roofing material have a color palette that is environmentally friendly.

The proposed lighting for the project follows Washoe County code as it relates to dark sky illumination.

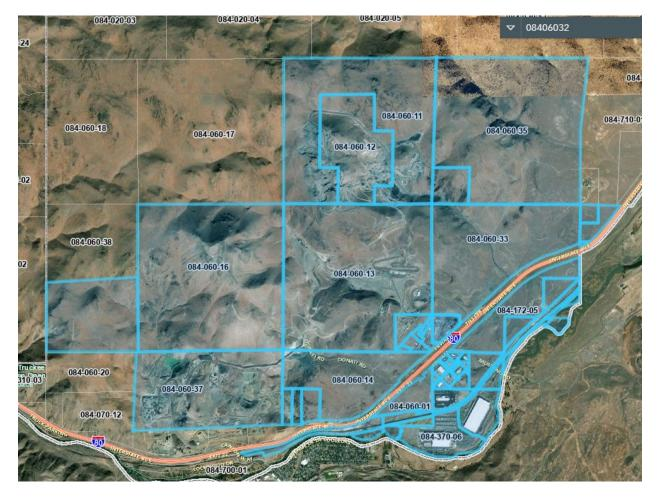
Thank you for the opportunity to review the project that may have impacts on our natural resources and any questions call us at 775-750-8272.

Sincerely,

Shaffer-Tyler


Public Notice

WSUP21-0026 (Sparks Mustang)



55 parcels at 5500 feet

SPARKS MUSTANG, LLC SPECIAL USE PERMIT



Prepared by:



September 8, 2021

WSUP21-0026 EXHIBIT D

SPARKS MUSTANG, LLC

Special Use Permit

Prepared for:

Sparks Mustang, LLC

11111 Santa Monica Boulevard

Los Angeles, California 90025

Prepared by:

Christy Corporation, Ltd.

1000 Kiley Parkway

Sparks, Nevada 89436

(775) 502-8552

September 8, 2021

WSUP21-0026 EXHIBIT D

SPARKS MUSTANG, LLC – SPECIAL USE PERMIT

Table of Contents

Introduction	1
Project Location	1
Existing Conditions	2
Project Description and Request	7
Special Use Permit Findings	11

List of Figures:

Figure 1 – Vicinity Map	1
Figure 2 – Aerial View	2
Figure 3 – Existing Conditions	3
Figure 4 – Existing Conditions	
Figure 5 – Existing Conditions	5
Figure 6 – Existing Conditions	
Figure 7 – Preliminary Site Plan	
Figure 8 – Typical Building Elevation/Rendering	

Appendices:

Washoe County Development Application Owner Affidavit Special Use Permit Application Property Tax Verification

Attachments:

Preliminary Site and Grading Plans Drainage Report TMWA Discovery

i

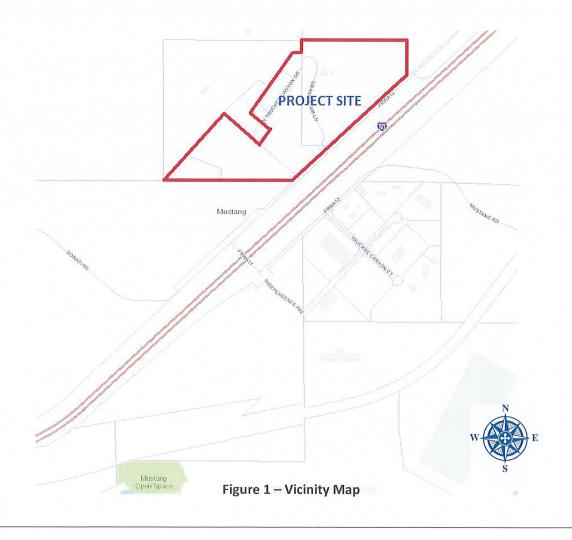
Introduction

This application includes the following request:

• A **Special Use Permit** to allow for the establishment of a warehousing use within the Industrial (I) regulatory zone; to allow for Major Grading per the standards of Section 110.438.35 of the Washoe County Development Code; and to allow for modification of standards to permit 2:1 graded slopes and to reduce exterior landscaping.

Project Location

The project site (APN #'s 084-060-32, 084-090-04, 05, 12, 13, and 16) consists of 36.26± acres located on the north side of Interstate 80 in Mustang. Specifically, the site is located along the northern Interstate 80 frontage road at Exit 23, as depicted below in Figure 1.



Existing Conditions

The project site is currently developed as an industrial materials processing plant that is operated by Q&D Construction. This includes the crushing and processing of construction debris such as concrete and asphalt. Material, including large chunks of concrete and asphalt, are trucked into the site and loaded into a crusher that pulverizes the material into small pieces that can be used for other construction applications such as road base. In addition, the operation includes the storage of heavy equipment, pre-cast operations, and various industrial support services.

The project site is generally flat except for the northern boundary which includes steeper slopes as it approaches the ridgeline to the north. The existing Q&D operations have previously disturbed all developable portions of the property (approximately 85% of the total site area).


Surrounding uses include industrial and warehousing to the south (across Interstate 80) and to the north at the top of the ridge. A motorsports park also exists to the north and hosts various racing events on a limited basis throughout the year. Reno Drain Oil operates a petroleum recycling facility that abuts the site to the north at the west-central portion of the property. This facility is accessed through the Sparks Mustang, LLC site by an existing access easement.

Figure 2 (below) provides an aerial view of the site and depicts existing site disturbance along with the Reno Drain Oil facility noted previously.



Figure 2 – Aerial View

Figures 3 (below) and 4 through 6 (following pages) depict the existing onsite conditions.



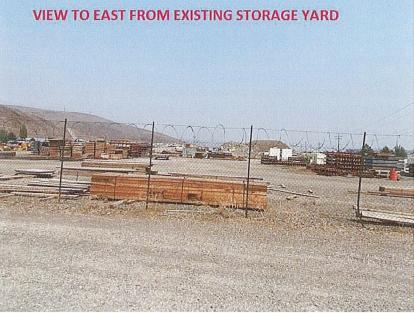
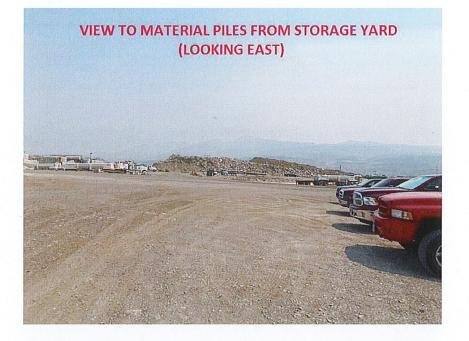


Figure 3 – Existing Conditions







Figure 4 – Existing Conditions







Figure 5 – Existing Conditions






Figure 6 – Existing Conditions

Project Description and Request

The first component of this Special Use Permit (SUP) is to allow for the establishment of a new $529,250\pm$ square foot warehousing and distribution facility to be located at the $36.26\pm$ acre site. To construct the new warehouse use, the existing Q&D operations will be vacated from the site, including removal of site debris and existing dilapidated buildings. A new single warehouse structure will be constructed at the property and will include east/west orientation.

The primary warehouse structure is proposed to be $514,250\pm$ square feet and will include two $7,500\pm$ square foot offices at the western and eastern edges. Truck bays will line the northern and southern walls of the warehouse building. Access to the site will be from an existing western access at the I-80 frontage road along with a new eastern access that will also connect to the frontage road.

Employee parking will be provided adjacent to the offices and includes $131\pm$ spaces on the west and $59\pm$ spaces on the east. Additionally, $58\pm$ truck parking spaces will be located on the north side of the parcel, adjacent to the northern drive aisle. Internal circulation will consist of a looping drive aisle that circles the building and connects at the two accesses along the frontage road. This provides for safe and efficient vehicle and truck circulation within the site and maintains access to the existing Reno Drain Oil facility to the north.

The western edge of the site many be developed with additional building area in the future but is currently proposed to remain as outdoor storage, as exists today. However, the area will be improved to include gravel base and a solid screen fence that will buffer the view into the site. This, coupled with new exterior landscaping on the west side, ensures that a much more visual pleasing appearance will occur over the current conditions.

The area proposed for development essentially consists of the areas previously disturbed by the existing Q&D operations. However, with the grading proposed (and described in the following section), a much more refined project appearance will result. In fact, it is anticipated that development of the site, as proposed, will greatly enhance the visual aesthetics of the area, especially from Interstate 80.

Stormwater detention will be provided at the southwest corner of the site, ensuring that flows off the property are equal to or less than those in the pre-development condition. The existing mature landscaping that is included in the southern streetscape will remain and will be enhanced to ensure full compliance with Washoe County standards. This will result in an immediate highly effective screen that will soften the appearance of the building from the freeway.

Steeper slopes that exist at the northwest corner of the property will continue to remain undisturbed. No cutting of the hillside will occur. Overall, it is proposed to disturb 31.01± acres (85%) of the site which essentially is the same amount of site disturbance that exists now under the current operations.

Figure 7 (following page) depicts the preliminary project site plan.




Figure 7 – Preliminary Site Plan

Figure 8 (below) depicts a conceptual elevation/rendering of a building comparable to what is being proposed at the Sparks Mustang, LLC site.



Figure 8 – Typical Building Elevation/Rendering

The second component of this SUP request is to allow for Major Grading, as defined in Section 110.438.35 of the Washoe County Development Code. Specifically, the Major Grading Permit Thresholds triggered by this application include those outlined in Section 110.4.8.35(a)(1)(i) and (ii).

The Development Code sections noted above refer to grading on slopes 15% or less. Per 110.438.35(1)(i), a SUP is triggered for grading of an area more than 4 acres in size. As proposed, 31.01± acres will be graded with the project. However, this grading is essentially a recontouring of the existing areas of disturbance and will have very limited visual impact.

The second SUP "trigger" is to allow for the excavation of 5,000 cubic yards or more at the site (110.438.35(1)(ii). As proposed, the Sparks Mustang, LLC project will include approximately 450,000 cubic yards of cut and 103,000 cubic yards of fill. Once again, the area proposed for disturbance is already highly disturbed and the proposed grading is tailored for the specific use being developed at the site. Once complete, the Sparks Mustang, LLC project will result in a much more visually appealing project than what is occurring onsite now.

Grading proposed is consistent with an industrial site of this scale and density. The project is highly consistent with other warehousing/distribution uses in the area directly complements those located across Interstate 80 to the south. Most importantly, grading will occur in areas previously disturbed and will not encroach upon hillside areas to the north, ensuring that visual degradation of the site, including hillside scarring, will not occur.

A detailed grading and drainage plan, prepared by Reno Engineering, is included as an attachment to this report.

The final component of this request is to allow for the modification of standards related to graded slopes and landscaping. First, it is requested to allow for the implementation of 2:1 slopes along the northern project boundary, as depicted on the attached grading plan. The use of 2:1 slopes is beneficial as it will ensure that visual scarring along the northern hillside will not occur. If typical County standards (3:1 slopes) were implemented in these areas, daylighting of graded slopes would extend significantly further to the north and would result in visual impact.

The 2:1 slopes proposed are consistent with grading that has already occurred onsite and will be fully screened by the intervening building. Allowing 2:1 slopes in this area will not result in any negative visual impacts. In fact, it ensures that they will not occur. Slopes will be stabilized with the use of native revegetation and will be supported by a geotechnical investigation at the time of final permitting.

The second modification request is to eliminate the northern and eastern perimeter landscaping. Landscaping of these setback areas serves no functional purpose as it cannot be seen outside of the project site. The intervening Sparks Mustang, LLC project site will fully screen this area from view of the frontage road and freeway. Additionally, locating landscaping in the northern and eastern setback would be in stark contrast to the native hillside vegetation and would result in an awkward, out-of-place appearance.

The western perimeter will include code-required perimeter landscaping to ensure a visually pleasing appearance from the freeway and further screen outside storage areas. The southern landscape setback already includes mature trees (as depicted in Figure 6) and will include additional shrubs to ensure full compliance with Washoe County standards. A highly effective and attractive landscape screen will exist along the project frontage from day-one which is highly beneficial since this is the frontage visible from Interstate 80.

The requested modifications are entirely permissible per Development Code standards and procedures and will not result in negative impacts to surrounding properties or the overall area. The modifications are consistent with other industrial properties in the area and will not detract from the overall project design and appearance.

Special Use Permit Findings

In order to approve a Special Use Permit, the following findings must be made. Responses are provided in **bold**.

1. Consistency. The granting of the special use permit is consistent with the policies and maps of the Comprehensive Plan Elements and the Area Plan in which the property is located.

The Sparks Mustang project is consistent with the existing Industrial Master Plan and Regulatory Zone designations and is a permissible use per Development Code standards. The East Truckee Canyon Area Plan supports the project by encouraging industrial development in the Mustang area, including the adaptive reuse of existing properties in the area.

2. Adequate Public Facilities. Adequate utilities, roadway improvements, sanitation, water supply, drainage, and other necessary facilities must exist or will be provided.

The site is already developed and operating as an industrial use. Utilities are in place and appropriate access on and off of Interstate 80 is already occurring and has proven to function well with industrial truck traffic. The Truckee Meadows Water Authority (TMWA) owns and operates the tank abutting the project site and will provide municipal water service. A TMWA Discovery verifying water service has been completed. A commercial septic system will be installed (subject to Health Department approval).

3. Site Suitability. The site must be physically suitable for the proposed use and for the intensity of development.

As noted previously, the site area proposed for development is basically flat and already developed with an industrial use type(s). The Sparks Mustang, LLC project is an excellent adaptive reuse of the site and will allow for a much more attractive project than what exists today. Infrastructure and services needed to serve the project are already in place or can easily be extended at the developer's expense.

4. Issuance Not Detrimental. Issuance of the permit may not be significantly detrimental to the public health, safety or welfare; have a detrimental impact on adjacent properties; or be detrimental to the character of the surrounding area.

Issuance of this SUP will allow for the site to come into full compliance with Washoe County Development Code standards and will not result in any negative impacts to the surrounding area. The use proposed is consistent with the existing Industrial zoning and is complementary to other warehousing uses in the Mustang area. Furthermore, site improvements will greatly enhance the aesthetics of the area above and beyond what currently exists today.

APPENDICES

WSUP21-0026 EXHIBIT D

Washoe County Development Application

Your entire application is a public record. If you have a concern about releasing personal information, please contact Planning and Building staff at 775.328.6100.

Project Information	S	Staff Assigned Case No.:						
Project Name: Sparks	Mustang, I	LC						
Project A SUP to allow for Description: grading per Sectio landscaping.	the establishment on 110.438.35; and m	of a warehousing use in the Industrial zone; major nodifications to standards related to slopes and						
Project Address:11998 Intersta	ate 80 East, Mustang	j, NV 89434						
Project Area (acres or square fe	et):36.26 acres							
Project Location (with point of re	ference to major cross	streets AND area locator):						
The site is located north of	Interstate 80, alo	ong the frontage road at Ex	it 23 in Mustang.					
Assessor's Parcel No.(s):	Parcel Acreage:	Assessor's Parcel No.(s):	Parcel Acreage:					
084-060-32	17.66 acres							
084-090-04, 05, 12, 13, and 16	18.6 acres							
Indicate any previous Washo Case No.(s).	e County approval	s associated with this applicat	lion:					
Applicant Inf	ormation (attach	additional sheets if necess	sary)					
Property Owner:		Professional Consultant:						
Name: Sparks Mustang, LLC		Name: Christy Corporation, LTD						
Address:11111 Santa Monica	Blvd.	Address:1000 Kiley Pkwy.						
Los Angeles, CA	Zip: 90025	Sparks, NV	Zip:89436					
Phone: 805-207-1830	Fax:	Phone: 775-502-8552	Fax:					
Email:jlichter@industrialrealtyg	roup.com	Email:mike@christynv.com						
Cell: 805-207-1830	Other:	Cell: 775-250-3455	Other:					
Contact Person: Justin Lichter		Contact Person:Mike Railey						
Applicant/Developer:		Other Persons to be Contact	ed:					
Name:Industrial Realty Group		Name:						
Address:11111 Santa Monica	3lvd.	Address:						
Los Angeles, CA	Zip: 90025	Zip:						
Phone: 775-772-6923	Fax:	Phone: Fax:						
Email:rmassey@irga.com		Email:						
Cell: 775-772-6923	Other:	Cell: Other:						
Contact Person:Rex Massey		Contact Person:						
	For Office	Use Only						
Date Received:	Initial:	Planning Area:						
County Commission District:		Master Plan Designation(s):						
CAB(s):		Regulatory Zoning(s):						

Property Owner Affidavit

Applicant Name: SPARKS MUSTANG, LLC

The receipt of this application at the time of submittal does not guarantee the application complies with all requirements of the Washoe County Development Code, the Washoe County Master Plan or the applicable area plan, the applicable regulatory zoning, or that the application is deemed complete and will be processed.

STATE OF NEVADA

COUNTY OF WASHOE

JUSTIA LICHTER

(please print name)

being duly sworn, depose and say that I am the owner* of the property or properties involved in this application as listed below and that the foregoing statements and answers herein contained and the information herewith submitted are in all respects complete, true, and correct to the best of my knowledge and belief. I understand that no assurance or guarantee can be given by members of Planning and Building.

(A separate Affidavit must be provided by each property owner named in the title report.)

Assessor Parcel Number(s): 084-060-32, 084-090-04, 05, 12, 13, \$16 Printed Name JUSTIN LICHTER Signed 4020 KIAROSS LAKES PARKWAY Address SVITE 200 RICHFIELD, OF Subscribed and sworn to before me this minim Antotary Stamp) luc day of VERTEMBER, 2021 GAIL T. MODZELEWSKI NOTARY PUBLIC Notary Public in and for said county and state STATE OF OHIO Recorded in Lake County My commission expires: 9/14/2023 My Comm. Exp. 9/14/2023 *Owner refers to the following: (Please mark appropriate box.) Owner

- Corporate Officer/Partner (Provide copy of record document indicating authority to sign.)
- Dever of Attorney (Provide copy of Power of Attorney.)
- Owner Agent (Provide notarized letter from property owner giving legal authority to agent.)
- Property Agent (Provide copy of record document indicating authority to sign.)
- Letter from Government Agency with Stewardship

Community Services Department

Planning and Building

SPECIAL USE PERMIT

(see page 7)

SPECIAL USE PERMIT FOR GRADING (see page 9)

SPECIAL USE PERMIT FOR STABLES (see page 12)

APPLICATION



Community Services Department Planning and Building 1001 E. Ninth St., Bldg. A Reno, NV 89512-2845

Telephone: 775.328.6100

Special Use Permit Application Supplemental Information

(All required information may be separately attached)

1. What is the project being requested?

A Special Use Permit to allow for the establishment of a warehousing use within the Industrial (I) regulatory zone; to allow for Major Grading per the standards of Section 110.438.35 of the Washoe County Development Code; and to allow for modification of standards to permit 2:1 graded slopes and to reduce exterior landscaping.

2. Provide a site plan with all existing and proposed structures (e.g. new structures, roadway improvements, utilities, sanitation, water supply, drainage, parking, signs, etc.)

Refer to attached preliminary site plan.

3. What is the intended phasing schedule for the construction and completion of the project?

Pad development is anticipaed to commence early 2022 with vertical construction to follow (anticipated summer 2022).

4. What physical characteristics of your location and/or premises are especially suited to deal with the impacts and the intensity of your proposed use?

The project is an adaptive reuse of an existing disturbed site. The property is well suited for the type of use and density proposed. Refer to attached report for a detailed analysis.

5. What are the anticipated beneficial aspects or affects your project will have on adjacent properties and the community?

Redevelopment of this site will eliminate concrete recycling operation and heavy equipment storage and replace current use with a new industrial building which will greatly improve visual quality of the I-80 corridor. Much of the site will be paved and reduce dust and particulates. Remaining older buildings will be torn down and existing on-site groundwater wells plugged.

6. What are the anticipated negative impacts or affect your project will have on adjacent properties? How will you mitigate these impacts?

None, access to the site will be maintained. Existing easement will be paved. Site drainage will be greatly improved. Adjacent property may have opportunity to obtain a domestic water source and fire protection will be greatly enhanced. Refer to attached report for additional details.

7. Provide specific information on landscaping, parking, type of signs and lighting, and all other code requirements pertinent to the type of use being purposed. Show and indicate these requirements on submitted drawings with the application.

Approximately 450,000 cubic yards of cut and 103,000 cubic yards of fill. Refer to attached report.

December 2018

8. Are there any restrictive covenants, recorded conditions, or deed restrictions (CC&Rs) that apply to the area subject to the special use permit request? (If so, please attach a copy.)

C Yes	🖬 No

9. Utilities:

a. Sewer Service	Private Commercial Septic	
b. Electrical Service	NV Energy	······
c. Telephone Service	AT&T	·····
d. LPG or Natural Gas Service	LPG	
e. Solid Waste Disposal Service	Waste Management	
f. Cable Television Service	AT&T or Charter Communications	
g. Water Service	TMWA	

For most uses, Washoe County Code, Chapter 110, Article 422, Water and Sewer Resource Requirements, requires the dedication of water rights to Washoe County. Please indicate the type and quantity of water rights you have available should dedication be required.

h. Permit #		acre-feet per year	
i. Certificate #	19042,66825,66827,74927	acre-feet per year	20.0027 (underground)
j. Surface Claim #		acre-feet per year	
k. Other #		acre-feet per year	

Title of those rights (as filed with the State Engineer in the Division of Water Resources of the Department of Conservation and Natural Resources).

Existing mature landscaping, fencing, and the proposed building will all serve to screen disturbed areas.

10. Community Services (provided and nearest facility):

a. Fire Station	TMFPD Station 46 (reciprocal from City of Sparks and Storey County)
b. Health Care Facility	Renown Regional Medical Center
c. Elementary School	N/A
d. Middle School	N/A
e. High School	N/A
f. Parks	Lockwood River Trail/Interpretive Park
g. Library	Washoe County - Sparks Branch
h. Citifare Bus Stop	N/A

Special Use Permit Application for Grading Supplemental Information

(All required information may be separately attached)

1. What is the purpose of the grading?

Grading will be used to create a building pad for a new industrial building, parking, driveways, and fire suppression storage tank.

2. How many cubic yards of material are you proposing to excavate on site?

Approximately 450,000 cubic yards of cut and 103,000 cubic yards of fill. Refer to attached report.

3. How many square feet of surface of the property are you disturbing?

A total of 31.01 acres will be disturbed.

4. How many cubic yards of material are you exporting or importing? If none, how are you managing to balance the work on-site?

Approximately 450,000 cubic yards of cut and 103,000 cubic yards of fill. Refer to attached report.

5. Is it possible to develop your property without surpassing the grading thresholds requiring a Special Use Permit? (Explain fully your answer.)

Given the size of the site and existing disturbance that has already occurred, it is not possible to grade below the established SUP thresholds.

6. Has any portion of the grading shown on the plan been done previously? (If yes, explain the circumstances, the year the work was done, and who completed the work.)

The area proposed to be graded is 100% disturbed. The grading proposed allows for redevelopment of the property, as described in the attached report.

7. Have you shown all areas on your site plan that are proposed to be disturbed by grading? (If no, explain your answer.)

Yes.

8. Can the disturbed area be seen from off-site? If yes, from which directions and which properties or roadways?

The proposed building and landscape improvements will screen all onsite grading. Refer to attached report for additional details.

9. Could neighboring properties also be served by the proposed access/grading requested (i.e. if you are creating a driveway, would it be used for access to additional neighboring properties)?

Neighboring property (Reno Drain Oil) will continue to be served by existing access easement.

10. What is the slope (horizontal/vertical) of the cut and fill areas proposed to be? What methods will be used to prevent erosion until the revegetation is established?

As described in the attached report, a modification to standards to allow for 2:1 slopes is requested. Native revegetation will be used to stabilize slopes.

11. Are you planning any berms?

Yes	NoXX	If yes, how tall is the berm at its highest?

12. If your property slopes and you are leveling a pad for a building, are retaining walls going to be required? If so, how high will the walls be and what is their construction (i.e. rockery, concrete, timber, manufactured block)?

No retaining walls are proposed.

13. What are you proposing for visual mitigation of the work?

Existing mature landscaping, fencing, and the proposed building will all serve to screen disturbed areas.

14. Will the grading proposed require removal of any trees? If so, what species, how many and of what size?

No.

15. What type of revegetation seed mix are you planning to use and how many pounds per acre do you intend to broadcast? Will you use mulch and, if so, what type?

Areas to be revegtated will include a native seed mix to the approval of the WSCD.

16. How are you providing temporary irrigation to the disturbed area?

If deemed necessary, temporary irrigation will be provided at revegetation locations.

17. Have you reviewed the revegetation plan with the Washoe Storey Conservation District? If yes, have you incorporated their suggestions?

Revegetation (as necessary) will include a WSCD approved seed mix.

18. Are there any restrictive covenants, recorded conditions, or deed restrictions (CC&Rs) that may prohibit the requested grading?

	Yes	NoXX	If yes, please attach a copy.	
--	-----	------	-------------------------------	--

1		
¢	2	1
ç	-)
9		1
ñ	1	2
5	5	-

Bill Detail

Washoe County Treasurer P.O. Box 30039, Reno. NV 89520-3039 ph: (775) 328-2510 fax: (775) 328-2500 Email: tax@washoecounty.us

> Washoe County Treasurer Tammi Davis

Bill Detail							
	Back to A	Back to Account Detail	Change (Change of Address	Print this Page	age	Plane mileck
Washoe	Washoe County Parcel Information	cel Informat	ion				Please make checks payable to:
	Parcel ID		Status	us	Las	Last Update	WASHOE COUNTY TREASURER
	08406032		Active	ve	9/7/202	9/7/2021 1:38:58 AM	
Current SPARKS SPARKS SPARKS SPARKS SPARS	Current Owner: SPARKS MUSTANG LLC 11111 SANTA MONICA BLVD STE 800 LOS ANGELES, CA 90025	C NBLVD STE 80 125	0	SITUS: 11998 INT WASHOE (SITUS: 11998 INTERSTATE 80 E WASHOE COUNTY NV		Mailing Address: P.O. Box 30039 Reno, NV 89520-3039 Overnight Address:
Taxing District 4000	District			Geo CD:			1001 E. Ninth St., Ste D140 Reno, NV 89512-2845
			Legal Description	tion			
RAC W2	FRAC W2 NE4 SW4 SW4 SEC 10 TWP 19N	4 SEC 10 TW	P 19N RGE 21E				
							Change of Address
Installments	nents						
Period	Due Date	Tax Year	Тах	Penalty/Fee	Interest	Total Due	All requests for a mailing
INST 1	8/16/2021	2021	\$0.00	\$0.00	\$0.00	\$0.00	submitted in writing,
INST 2	10/4/2021	2021	\$4,966.68	\$0.00	\$0.00	\$4,966.68	including a signature
INST 3	1/3/2022	2021	\$4,966.67	\$0.00	\$0.00	\$4,966.67	form).
INST 4	3/7/2022	2021	\$4,966.67	\$0.00	\$0.00	\$4,966.67	To submit vour address

https://nv-washoe-treasurer.manatron.com/Tabs/TaxSearch/AccountDetail/BillDetail.aspx?p=08406032&a=110893&b=2021270810&y=2021&t=5147807

To submit your address change online click here

\$14,900.02

\$0.00

\$0.00

\$14,900.02

Total Due:

Bill Detail

Washoe County Treasurer P.O. Box 30039, Reno. NV 89520-3039 ph: (775) 328-2510 fax: (775) 328-2500 Email: tax@washoecounty.us

> Washoe County Treasurer Tammi Davis

Bill Detail

Pay By Check	Please make checks	payable to:	te WASHOE COUNTY TREASURER		Mailing Address: P.O. Box 30039 Reno, NV 89520-3039 Overnight Address:	1001 E. Ninth St., Ste D140 Reno, NV 89512-2845			Change of Address	All requests for a mailing		\$0.00 submitted in writing,	\$582.26 including a signature (including a signature contine)	\$582.25 form).	\$582.25 To submit vour address	
hic Dado			Last Update	9/7/2021 1:38:58 AM	80 E VTY NV			0			101					
Drint +				2/6	SITUS: 0 INTERSTATE 80 E WASHOE COUNTY NV	Geo CD:		Township 19			5	00.0\$ 00	00.0\$ 00	00.0\$ 000	00.0\$ 00	
of Addrace	Clidinge of Audress		sn	ve	SITUS: 0 INTER WASHO	Geo	tion	Lot Block Range 21 Township 19			renaity/ree	\$0.00	\$0.00	\$0.00	\$0.00	and the second
		on	Status	Active	O		Legal Description	1			IaX	\$0.00	\$582.26	\$582.25	\$582.25	
Back to Account Datail	רטמוור הברמון	el Informati			BLVD STE 80			PECIFIED Sec			lax rear	2021	2021	2021	2021	
Rack to Ar	DALK LU AL	Washoe County Parcel Information	Parcel ID	08409004	Current Owner: SPARKS MUSTANG LLC 111111 SANTA MONICA BLVD STE 800 LOS ANGELES, CA 90025	District		SubdivisionName _UNSPECIFIED Section 9		3	Due Date	8/16/2021	10/4/2021	1/3/2022	3/7/2022	Lo Microsofte de la composition de la c
		Washoe			Current Owner: SPARKS MUSTAN 11111 SANTA MO LOS ANGELES, CA	Taxing District 4000		Subdivisic	Tnetallmonte	-	rerioa	INST 1	INST 2	INST 3	INST 4	And a second sec

https://nv-washoe-treasurer.manatron.com/Tabs/TaxSearch/AccountDetail/BillDetail.aspx?p=08409004&a=110931&b=2021270492&y=2021&t=5147826

WSUP21-0026 EXHIBIT D 1/2

-
2
2
1
2
0

Bill Detail

Washoe County Treasurer P.O. Box 30039, Reno, NV 89520-3039 phr. (775) 328-2510 fax: (775) 328-2500 Email: tax@washoecounty.us

Washoe County Treasurer Tammi Davis

Print this Page

Address

	Last Update	9/7/2021 1:38:58 AM
mation	Status	Active
Washoe County Parcel Information	Parcel ID	08409005

SPARKS MUSTANG LLC Current Owner:

11111 SANTA MONICA BLVD STE 800 LOS ANGELES, CA 90025

Taxing District

Geo CD:

4000

Legal Description

Lot Block Range 21 Township 19 SubdivisionName _UNSPECIFIED Section 9

Installments	SIN				production of the second s	edates non-stary data transformed to the province of the Automatical Star Star Star Star Star Star Star Star
Period	Due Date	Tax Year	Тах	Penalty/Fee	Interest	Total Due
INST 1	8/16/2021	2021	\$0.00	\$0.00	\$0.00	\$0.00
INST 2	10/4/2021	2021	\$273.27	\$0.00	\$0.00	\$273.2
INST 3	1/3/2022	2021	\$273.26	\$0.00	\$0.00	\$273.26
INST 4	3/7/2022	2021	\$273.26	\$0.00	\$0.00	\$273.26
	нон	Total Due:	\$819.79	\$0.00	\$0.00	\$819.79

Reno, NV 89520-3039 Reno, NV 89512-2845 1001 E. Ninth St., Ste **Overnight Address:** Please make checks Change of Address WASHOE COUNTY Mailing Address: P.O. Box 30039 Pay By Check TREASURER payable to: D140

ш

11972 INTERSTATE 80 WASHOE COUNTY NV

SITUS:

All requests for a mailing address change must be (unless using the online including a signature submitted in writing, form).

0 1

9

e

change online click here To submit your address

9 6

https://nv-washoe-treasurer.manatron.com/Tabs/TaxSearch/AccountDetail/BillDetail.aspx?p=08409005&a=110932&b=2021270362&y=2021&t=5147827

Bill Detail

Washoe County Treasurer P.O. Box 30039, Reno, NV 89520-3039 ph: (775) 328-2510 fax: (775) 328-2500 Email: tax@washoecounty.us

> Washoe County Treasurer Tammi Davis

ī
t d
Č
α

Dav Rv Chock		payable to:	Last Update TRFASIIRFR	1:38:58 AM	Mailing Address: P.O. Box 30039 Reno, NV 89520-3039 Overnight Address:	1001 E. Ninth St., Ste D140 Reno, NV 89512-2845			Change of Address	All requests for a mailing	\$0.00 submitted in writing,	\$584.83 including a signature	\$584.83 (unless using the online form).	\$584.83 To submit vour address
	dress Print this Page		Last	9/7/2021	SITUS: 11940 INTERSTATE 80 E WASHOE COUNTY NV	Geo CD:		PECIFIED Section 9		Danaltu/Faa Interact		\$0.00 \$0.00	\$0.00 \$0.00	\$0.00 \$0.00
	Change of Address	cion	Status	Active			Legal Description	Lot Block Range 21 Township 19 SubdivisionName _UNSPECIFIED Section 9		Do		\$584.83	\$584.83	\$584.83
	Back to Account Detail	cel Informat			BLVD STE 80 25			Inship 19 Sul		Tav Voar	2021	2021	2021	2021
	Back to A	Washoe County Parcel Information	Parcel ID	08409012	Current Owner: SPARKS MUSTANG LLC 11111 SANTA MONICA BLVD STE 800 LOS ANGELES, CA 90025	Taxing District 4000		Block Range 21 Tow	Tacial circuit	Dariod Due Date		INST 2 10/4/2021	INST 3 1/3/2022	INST 4 3/7/2022

https://nv-washoe-treasurer.manatron.com/Tabs/TaxSearch/AccountDetail/BillDetail.aspx?p=08409012&a=110936&b=2021270599&y=2021&t=5147829

1/2

Bill Detail

Washoe County Treasurer P.O. Box 30039, Reno. NV 89520-3039 ph: (775) 328-2510 fax: (775) 328-2500 Email: tax@washoecounty.us

> Washoe County Treasurer Tammi Davis

Bill Detail

		payable to:	Last Update TRFASURER	9/7/2021 1:38:58 AM	Mailing Address: P.O. Box 30039 Reno, NV 89520-3039	Overnight Address: 1001 E. Ninth St., Ste D140 Reno, NV 89512-2845			Change of Address	Total Due All requests for a mailing	\$0.00 submitted in writing,	\$1,807.21 including a signature	\$1,807.21 form).	
	Print this Page		Las	9/7/202	SITUS: 11950 INTERSTATE 80 E WASHOE COUNTY NV			D Section 9		ee Interest	00.0\$ 00	00.0\$ 00	00.0\$ 00	
	Change of Address		Status	Active	SITUS: 11950 II WASHOE	Geo CD:	ption	_UNSPECIFIE		Penalty/Fee	\$0.00	\$0.00	\$0.00	-
		cion	Sta	AC	00		Legal Description	odivisionName		Тах	\$0.00	\$1,807.21	\$1,807.21	
	Back to Account Detail	sel Informat			BLVD STE 80	c 7		Inship 19 Sul		Тах Үеаг	2021	2021	2021	
-	Back to Ac	Washoe County Parcel Information	Parcel ID	08409013	Current Owner: SPARKS MUSTANG LLC 11111 SANTA MONICA BLVD STE 800	LUS ANGELES, CA 90025 Taxing District 4000		Lot Block Range 21 Township 19 SubdivisionName _UNSPECIFIED Section 9	nente	Due Date	8/16/2021	10/4/2021	1/3/2022	
		Washoe			Current SPARKS 11111 S.	LUS ANGELES, C Taxing District 4000		Lot Block	Tnstallments	Period	INST 1	INST 2	INST 3	

https://nv-washoe-treasurer.manatron.com/Tabs/TaxSearch/AccountDetail/BillDetail.aspx?p=08409013&a=110937&b=2021270639&y=2021&t=5147830

change online click here

\$5,421.63

\$0.00

\$0.00

\$5,421.63

Total Due:

Bill Detail

Washoe County Treasurer P.O. Box 30039, Reno, NV 89520-3039 phr. (775) 328-2510 fax: (775) 328-2500 Email: tax@washoecounty.us

> Washoe County Treasurer Tammi Davis

•	ā	
	a	
1	č	
-	-	
(Υ	

Detail Change of Address Print th ormation Status 9/7/ ormation Status 9/7/ Status Status 9/7/ Active Status 9/7/ STE 800 MASHOE COUNTY N 9/7 STE 800 MASHOE COUNTY N 9/7 I 1970 INTERSTATE I 1970 INTERSTATE Legal Description Geo CD: 1 2 SubdivisionName _UNSPECIFIED Section 21 \$0.00 \$0.00 \$0.00	hange of Address Prir Status Active Bactive Bescription Description Description Tax Penalty/Fee Int \$0.00 \$0.00	Print this Page Dlease make checks	payable to:	Last Update TRFASURFR	9/7/2021 1:38:58 AM		Overnight Address: 1001 E. Ninth St., Ste D140 Reno, NV 89512-2845			Change of Address	 st Total Due All requests for a mailing address change must be	\$0.00	o the terminal signature the terminal signature
Detail Change of ormation Statu ormation Statu STE 800 Active STE 800 Legal Descripti 19 SubdivisionName 21 21 \$0.00 21 \$0.00	Back to Account Detail Change of county Parcel Information Statu Parcel ID Statu Parcel ID Statu Parcel ID Active 08409016 Lc 08409016 Active 08409016 Lc Anta MonIcA BLVD STE 800 Active Anta Monica Bate Tax Year Anta Monica Bate Anta Monica Bate Anta Monica Bate Anta Monica Bate Anta Monica Bate <			S		SITUS: 11970 INTERSTATE 80 E WASHOE COUNTY NV	Geo CD:	no	UNSPECIFIED Section		Penalty/Fee Interest	\$0.00 \$0.00	¢0.00 ¢0.00
	Back to Account I Parcel ID 08409016 08409016 08409016 08409016 08409016 MUSTANG LLC ANTA MONICA BLVD S ANTA		rmation	Statu	Activ	STE 800		Legal Descripti	19 SubdivisionName				10 ¢2 630 74

To submit your address change online click here

\$2,630.23 \$7,890.70

\$0.00

\$0.00

\$2,630.23 \$7,890.70

2021 Total Due:

3/7/2022

INST 4



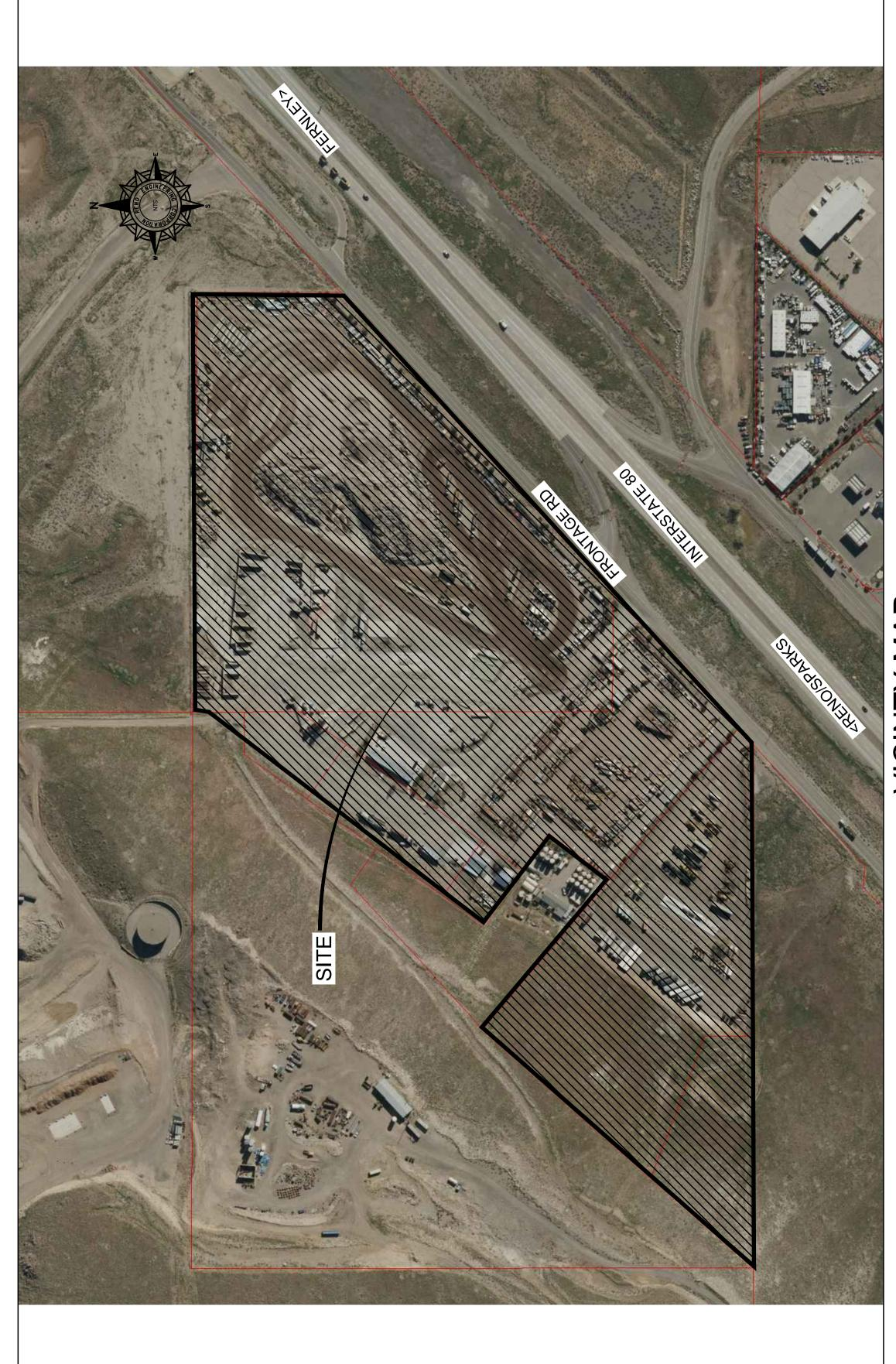
BY DATE

INEERING CORPORATION Farley, PE st Street, Suite 1400 7172 RENO ENGI Attn: Justin F One East 1st Reno, NV 89: Phone: 775-8 Email: iustin*i*

SNOISIVAR

SHEET INDEX

COVER SHEET	PRELIMINARY CONSTRAINTS MAP	PRELIMINARY SITE PLAN	PRELIMINARY GRADING PLAN	PRELIMINARY GRADING X-SECTIONS
C C	S	SP	GР	XS



Reno Engineering A Development Services Company

ONE EAST FIRST STREET #1400 Phone: (775) 852-5700 Fax: (775) 852-5707 ONE EAST FIRST STREET #1400

IST NO

BASIS OF BEARING & ELEVATION BASIS OF BEARING

; NORTH ED USING REAL 1.000197939. ц U K NEVADA STATE PLANE COORDINATE SYSTEM, WEST ZO AMERICAN DATUM OF 1983 / 1994, (NAD 83 / 94) DETERM TIME KINEMATIC (RTK) GPS OBSERVATIONS OF WASHOI SURVEY CONTROL. COMBINED GRID TO GROUND FACTO ALL DISTANCES SHOWN HEREIN ARE GROUND.), AS TAKEN FROM BOUNDARY INFO,

WET-STAMPED & DATED BY ENGINEER Щ DO NOT REFER TO ANY PLAN THE PROFESSIONAL I MATERIAL AND ITEM OTHER DOCUMENTS PREPARED BY THIS E ALL RESPONSIBILITY SEAU

THE ORIGINAL SET WET-STAMPED & DATED AND APPROVED AS NOTED BY CITY OF RENO BLDG DEPT & FIRE DEPT IS "PERMIT SET". REFER ALSO TO FD'S PLAN REVIEW COMMENTS.

**

*** IMPORTANT

"PERMIT SET" GOVERNS AT ALL TIMES. CONTRACTOR TO MAINTAIN A CLEAN COPY "PERMIT SET" FOR CONSTRUCTION AND CITY OF RENO'S INSPECTION.

Ю

COAEK SHEEL

BROJECT Y - MUSTANG

 ΔD

VICINTY MAP

ACCEPTED TO BE IN ANCES, AND

THE ENGINEER SHALL NOT BE RESPONSIBLE FOR, OR LIABLE FOR, UNAUTHORIZED CHANGES TO OR USES OF THESE PLANS. ALL CHANGES TO THE PLANS MUST BE IN WRITING AND MUST BE APPROVED BY THE ENGINEER.

OBTAIN LATEST ELECTRONIC FILE FROM REC PRIOR TO STAKING & CONSTRUCTION.THE ORIGINAL SET WET-STAMPED & DATED TBD AND APPROVED AS NOTED BY CITY OF RENO BLDG DEPT & FIRE DEPT IS "PERMIT SET". REFER ALSO TO FD'S PLAN REVIEW COMMENTS.

TOPOGRAPHY

CONTOURS AND SPOT GRADES SHOWN ON THESE PLANS WERE TAKEN FROM AERIAL MAPPING AND CONFORM TO THE FOLLOWING STANDARDS.

Z ACCURACY = 1/2 CONTOUR INTERVAL XY ACCURACY = 1/50" AT MAP SCALE

SPOTS = 1/4 CONTOUR INTERVAL

MAPS MUST BE FIELD CHECKED BEFORE USE

CONTRACTOR TO VERIFY WITH ENGINEER AND/OR SURVEYOR FOR THE LATEST SITE MAP

FEATURES IN SHADOW AND VEGETATION AREAS OR NEAR TALL OBJECTS MAY BE OBSCURED DUE TO PHOTOGRAPHIC ANGLE

MAPPING OUTSIDE OF CONTROL PERIMETER MAY NOT MEET MAP ACCURACY STANDARDS

SMALL SHADOW AREAS ARE NOT SHOWN FOR CLARITY

BASIS OF ELEVATION

NORTH AMERICAN VERTICAL DATUM OF 1988 (NAVD88) CONTRACTOR TO VERIFY & COORD W/ LATEST MAP, SITE LAYOUT PRIOR TO STAKING & CONSTRUCTION.

APPLICANT / DEVELOPER

INDUSTRIAL REALTY GROUP, LLC Care of: Rex Massey Phone: 775-772-6923 Email: rmassey@irgra.com

JURISDICTIONS:

WASHOE COUNTY - PLANNING DEPARTMENT Department of Planning and Building 1001 E Ninth St, Reno NV Phone (775) 328-6100, Fax (775) 328-6133

WASHOE COUNTY - DUST CONTROL PERMIT Washoe County Health District (WCHD) Air Quality Management Division Administrative Health Services (AHS) 1001 E. 9th Street, Building B, Reno NV 89512 Phone (775) 785-4110, Fax (775) 784-7225

STATE OF NEVADA - STORM WATER POLLUTION PREVENTION PLAN (SWPPP) NEVADA DIVISION OF ENVIRONMENTAL PROTECTION (NDEP) 901 South Stewart Street, Suite 4001, Carson County, Nevada 89701-5249 Phone (775) 687-9520, Fax (775) 687-5699

AT&T COMMUNICATION Chip Lyles, OSP Design Engineer AT&T Nevada, 745 W. Moana Lane, Room 220, Reno, NV Phone (775) 448-9248

NV ENERGY - ELECTRIC AND GAS SERVICE P.O. Box 10100, Reno, Nevada 89520

TRUCKEE MEADOWS WATER AUTHORITY (TMWA) 1355 Capital Blvd., Reno, NV 89502

GENERAL NOTE

THESE PLANS, HAVE BEEN PREPARED IN ACCORDANCE WITH ACCEPTED ENGINEERING PROCEDURES AND GUIDELINES, AND ARE BELIEVED TO BE IN SUBSTANTIAL COMPLIANCE WITH APPLICABLE STATUES, COUNTY ORDINANCES, AND /OR CITY STANDARDS. IN THE EVENT OF A CONFLICT BETWEEN ANY PORTION OF THESE PLANS AND COUNTY STANDARDS PROMPTLY NOTIFY ENGINEER, THE COUNTY STANDARDS SHALL APPLY. IN ACCORDANCE WITH GENERALLY ACCEPTED CONSTRUCTION PRACTICES, CONTRACTORS SHALL BE REQUIRED TO ASSUME SOLE AND COMPLETE RESPONSIBILITY FOR JOB SITE CONDITIONS DURING THE COUNTY REQUIREMENT SHALL BE MADE TO APPLY CONTINUOUSLY AND NOT BE LIMITED TO NORMAL WORKING HOURS, AND CONTRACTOR FURTHER AGREES TO DEFEND INDEMNIFY AND OWNER AND ENGINEER HARMLESS FROM ANY AND ALL LIABILITY, REAU OR ALLEGED, IN CONNECTION WITH THE PERFORMANCE OF WORK ON THIS PROJECT.

